
## American Auto Trail: South Carolina Highways 25 and 178 - A Journey Through History



American Auto Trail-South Carolina's U.S. Highways 25 and 178 (American Auto Trails) by Lyn Wilkerson

★★★★★ 4.7 0	out of 5
Language	: English
File size	: 434 KB
Text-to-Speech	: Enabled
Screen Reader	: Supported
Enhanced typesetting	: Enabled
Word Wise	: Enabled
Print length	: 74 pages
Lending	: Enabled



In the early 20th century, as the automobile became increasingly popular, a network of designated auto trails emerged across the United States. These trails, often following existing roads and highways, provided a way for travelers to navigate the country's vast and often uncharted territory. One of the most significant of these auto trails was the American Auto Trail, a transcontinental route that stretched from New York City to San Francisco.

In South Carolina, the American Auto Trail followed two primary routes: Highways 25 and 178. These highways, which are still in use today, offer a glimpse into the history of the American Auto Trail and the era of road travel that it represented.

### Highway 25

Highway 25, also known as the Savannah Highway, is a major north-south route that runs through the western part of South Carolina. The highway begins at the Georgia border and continues through the cities of Augusta, Aiken, and Columbia before terminating at the North Carolina border.

Highway 25 was an important part of the American Auto Trail, as it provided a direct route from the major cities of the East Coast to the beaches of Florida. The highway was also a popular route for tourists traveling to the Blue Ridge Mountains and other scenic areas of western South Carolina.

Today, Highway 25 is a busy highway that is used by both local and longdistance travelers. However, the highway still retains some of its historic charm, and there are several historic sites and attractions located along its route.

#### Highway 178


Highway 178, also known as the Cherokee Trail, is a major east-west route that runs through the central part of South Carolina. The highway begins at the Georgia border and continues through the cities of Greenville, Newberry, and Orangeburg before terminating at the coast in Charleston.

Highway 178 was also an important part of the American Auto Trail, as it provided a connection between the major cities of the East Coast and the Midwest. The highway was also a popular route for tourists traveling to the mountains and beaches of South Carolina.

Today, Highway 178 is a major highway that is used by both local and longdistance travelers. The highway still retains some of its historic charm, and there are several historic sites and attractions located along its route. South Carolina Highways 25 and 178 are two of the many historic highways that make up the American Auto Trail. These highways offer a glimpse into the history of road travel in the United States and provide a way for travelers to experience the beauty and diversity of the South Carolina landscape.


Whether you're a history buff, a road trip enthusiast, or simply looking for a scenic drive, a journey along South Carolina Highways 25 and 178 is sure to be a memorable experience.






### American Auto Trail-South Carolina's U.S. Highways 25 and 178 (American Auto Trails) by Lyn Wilkerson

****	4.7 out of 5
Language	: English
File size	: 434 KB
Text-to-Speech	: Enabled
Screen Reader	: Supported
Enhanced types	etting: Enabled







# Icky Island: An Unforgettable Adventure for Kids!

Introducing Icky Island: A Delightful One Act Play for Kids of All Ages In the realm of children's theater, the one act play format reigns supreme, captivating young...



# Kentucky Sunrise: An Unforgettable Journey into the Heart of Kentucky

By Fern Michaels A Literary Journey into the Soul of Kentucky Kentucky Sunrise is a...